



UNIKE Management and Planning Meetings, University of Roehampton, London, 11-12 September 2014

I hope that you are all looking forward to attending the UNIKE Workshop 4 that is scheduled to take place at the University of Roehampton from Sunday 7<sup>th</sup> September 2014; we are very much looking forward to meeting all of you. To assist you in planning your trip and getting around, we are pleased to provide the following information:

### **Travelling in London**

#### **General Information:**

In London, all bus stops have names and in some cases additional letters. I would recommend that you get an Oyster card at the tube station or the train station. The Oyster card makes journeys quicker and also, cash is no longer accepted on buses. The link to find out more details about public transport in London is <a href="www.tfl.gov.uk">www.tfl.gov.uk</a>.

### **Directions from airports**

**Heathrow**: The easiest way is to get the underground, **Piccadilly line**, to Hammersmith and then to get the 72 bus from bus stop K to the Whitelands campus. The bus station is above the tube station at Hammersmith. Leave the bus at Roehampton Lane / Danebury Avenue (Stop M). For further information see: http://www.heathrowairport.com/

**Gatwick**: Get the Gatwick express to **Clapham Junction**. Then get a train to **Barnes** (not Barnes Bridge) and then a taxi or the bus 72 (to Roehampton, Bessborough Road) or 265 (to Tolworth) to Whitelands. Leave the bus at Roehampton Lane / Danebury Avenue (Stop M). For further information see: http://www.gatwickairport.com/

**Stansted:** Get the train from the airport to **Liverpool Street Station** (it takes about one hour and a return ticket is £33.20). Then take the underground, **Central line** to **Bank** and then change **to Waterloo and City line** to **Waterloo Station**. Once at this station get a South West Train to **Barnes**. However, Waterloo and City line does not run <u>on Sundays</u>. Thus, on Sunday, take the Central Line from Liverpool Street to **Tottenham Court Road**, and change to **Northern line** towards south. The **Waterloo Station** is the 3<sup>rd</sup> stop, and from there take the train to **Barnes**. From Barnes Railway Station, you can take either a taxi or the bus 72 (to Roehampton, Bessborough Road) or 265 (to Tolworth) to Whitelands. Leave the bus at Roehampton Lane / Danebury Avenue (Stop M). For further information see: http://www.stanstedairport.com/

### **Train Station**

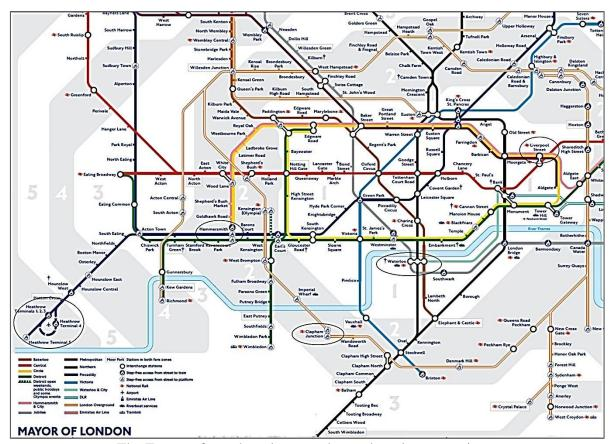
The nearest overland train station is **Barnes** (not Barnes Bridge) and you can get there with South West Trains from **Waterloo Station** or **Vauxhall** or **Clapham Junction**. It is then a





#### UNIKE Management and Planning Meetings, University of Roehampton, London, 11-12 September 2014

30 minute walk to Whitelands College (past the entrance to the main campus) or a short ride on the bus 72 (to Roehampton, Bessborough Road) or 265 (to Tolworth). The bus stop is Barnes (Stop B).Please do not get off the bus at the stop called Roehampton University main entrance, as this will be the main campus. You will need to get off 3 stops later at Roehampton Lane / Danebury Avenue (Stop M).



The Excerpt from the tube map shows the relevant stations.

From **Hammersmith** the bus **72** runs to Roehampton.

**Heathrow** is at the end of **Piccadilly line**.

From **Waterloo Station** and **Clapham Junction** you can get to **Barnes**, which is not on this map as it is not part of tube network.

When you fly to **Stansted** and take the Gatwick Express, you arrive at **Liverpool Street Station.** 

The real map can be downloaded from

https://www.tfl.gov.uk/cdn/static/cms/documents/standard-tube-map.pdf

And please, check out the latest information about public transportation in London www.tfl.gov.uk





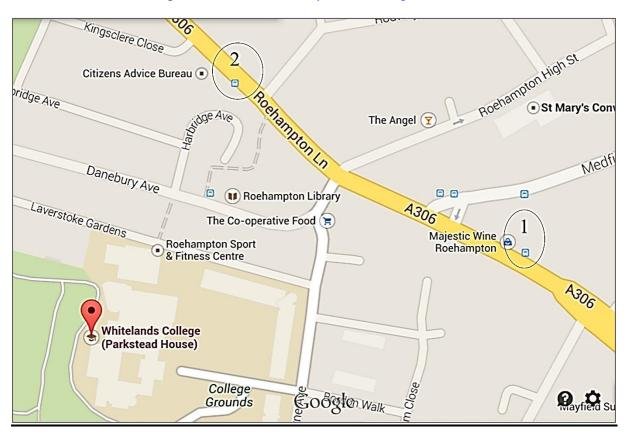
UNIKE Management and Planning Meetings, University of Roehampton, London, 11-12 September 2014

### **Getting to Whitelands College**

Whitelands College Holybourne Avenue London SW15 4JD

### **Accommodation**

Accommodation is situated within our halls of residences and there will be someone working on Sunday 7<sup>th</sup> September from 12pm – 8pm to give out keys and show you to your rooms. If you are arriving after this time, the keys will be left at Whitelands reception. Check out time is 10am on the day you depart and this time will have to be strictly adhered to. Luggage can be stored for you and I can arrange this on the day of your departure. For further information, please contact Julia.Noyce@roehampton.ac.uk



Bus stop 1 – from Hammersmith/Barnes (Roehampton Lane / Danebury Avenue, Stop M) Bus stop 2 – to Hammersmith/Barnes (Roehampton Lane / Danebury Avenue, Stop A)





UNIKE Management and Planning Meetings, University of Roehampton, London, 11-12 September 2014

### **Other Practicalities**

### **Catering**

Breakfast will be served in Whitelands diner. Refreshments and lunch will be served outside the main lecture theatre (G033).

There are also various evening events organised and these are indicated below:

Monday 8th September Informal BBQ on Whitelands lawn

Tuesday 9th September Gala dinner in the Manresa Chapel at

Whitelands

dinner at the Telegraph, Putney

Thursday 11th September Dinner at Whitelands Diner

All locations, except the Telegraph, are on the campus.

There is a small supermarket called Co-Operative Food close to the campus. Opening Hours: Mon - Sun 07:00 - 23:00

#### Workshop venue

The workshop will take place in Parkstead House, Whitelands College, which is number 33 on the map and you will also be accommodated on the same campus. Links to maps and directions to Whitelands College can be found below.

http://www.roehampton.ac.uk/uploadedFiles/Pages Assets/PDFs and Word Docs/Campus/FinalWK1outlinedNEWA4.pdf

http://www.roehampton.ac.uk/Contact-Us/

### **Audio Visual and Wi-Fi**

All of our audio visual equipment uses the Windows system so if you would like to use a Mac then you will need to bring your own VGA adaptor.

We will provide everyone with a wi-fi password and this will be given out on check in.





UNIKE Management and Planning Meetings, University of Roehampton, London, 11-12 September 2014

### The London Eye and The Telegraph

Wednesday 10th September

# The London Eye 4.30 pm

### The Telegraph 8.00 pm

Riverside Bldg, County Hall, Westminster Bridge Rd, LONDON SE1 7PB

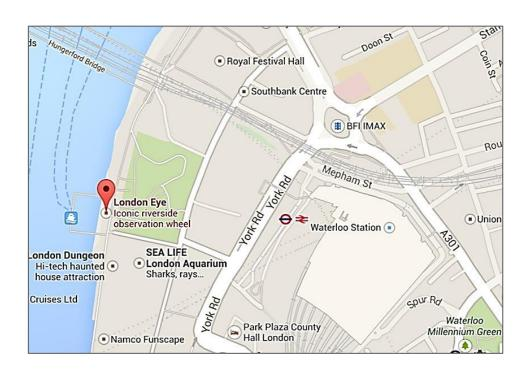
Putney Heath LONDON SW15 3TU T: +44 (0) 20 8788 2011

### **The London Eye**

Those who like to travel together; there will be a meeting at the main entrance of Whitelands College around 3:40 pm. In case there are any changes you will be informed.

Take either bus 72 (to East Acton/Brook Green) or bus 265 (to Wandsworth) to Barnes Rail Station. The bus stop is Roehampton Lane / Danebury Avenue (Stop A) - number 2 on the Getting to Whitelands map.

The Barnes Rail Station is the 7<sup>th</sup> bus stop. At the Barnes station take South West Trains to London Waterloo Rail Station. The Waterloo Rail Station is the final destination.







UNIKE Management and Planning Meetings, University of Roehampton, London, 11-12 September 2014

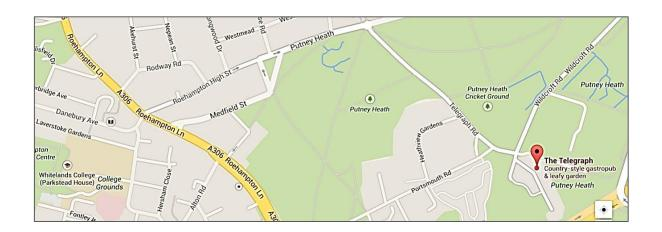
# **The Telegraph**

The address: Telegraph Road
Putney Heath
LONDON
SW15 3TU
T: + 44 (0)20 8788 2011

### Walking directions from Whitelands to the Telegraph

There will be a guided walk to the Telegraph. The meeting will be at the main entrance of Whitelands College at 7:25 pm.

Turn left onto Holybourne Avenue. Walk all the way to\_Roehampton Lane – and across it Continue onto Roehampton High Street. Walk straight ahead until you arrive to a small roundabout. Take the first exit right – Telegraph Road. Walk straight ahead – and you will end up at the pub.







UNIKE Management and Planning Meetings, University of Roehampton, London, 11-12 September 2014

## **Getting to the Richmond Gate Hotel**

Friday 12<sup>th</sup> September

Address: 152-158 Richmond Hill, Richmond TW10 6RP

Telephone: +44 (0)20 8940 0061



A taxi will be orgnized for delegates that are staying at the Richmond Gate Hotel.

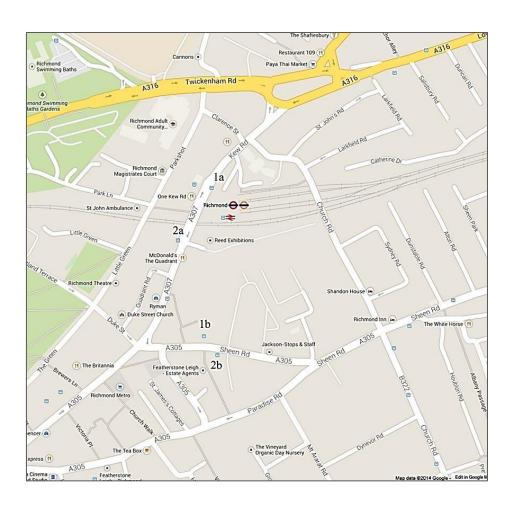
You can take the bus (72 or 265) to Barnes Station. From Barnes Station take South West Trains to Richmond Rail Station. Richmond Rail station is the final destination. From Richmond Rail Station you can take either the bus 371 to Kingston or the bus 65 to Kingston Station. The bus 371 will take you closer to the hotel than the bus 65. In case you use bus 371, the final stop is called American University. When using the bus 65, the final stop is called Nightingale Lane.





UNIKE Management and Planning Meetings, University of Roehampton, London, 11-12 September 2014

# **The Richmond Station Buses**



Bus stop 1a is Richmond (Stop D). The bus 371 to Kingston and the bus 65 to Kingston Station leaves here.

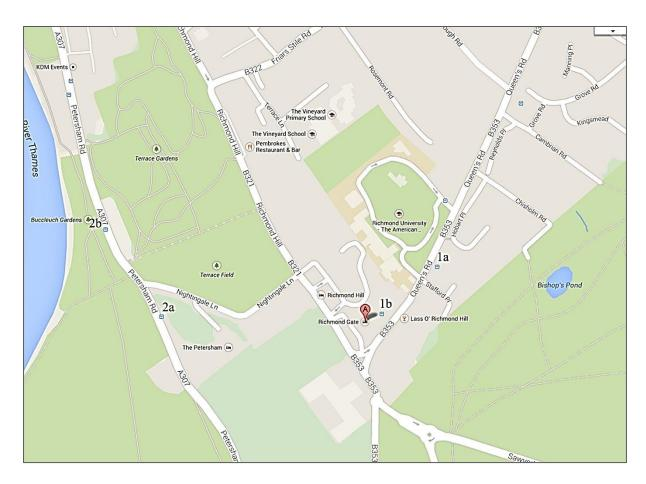
Bus stop 1b is Eton Street (Stop G). The Bus 371 to Kingston leaves here. Bus stop 2a is Richmond (Stop C). The bus 65 from the hotel arrives here. Bus stop 2b is Eton Street (Stop L). The bus 371 from the hotel arrives here.





UNIKE Management and Planning Meetings, University of Roehampton, London, 11-12 September 2014

# **Getting around at The Richmond Gate Hotel**



Bus stop 1a is American University the bus 371 from Richmond Station stops here. Bus stop 1b is American University. The bus 371 to Richmond Station leaves here. Bus stop 2a is Nightingale Lane. The bus 65 from Richmond Station stops here. Bus stop 2b is Nightingale The bus 65 to Richmond Station leaves here.